# CAÑADA COLLEGE GATEWAYS, CIRCULATION AND PARKING PROJECT

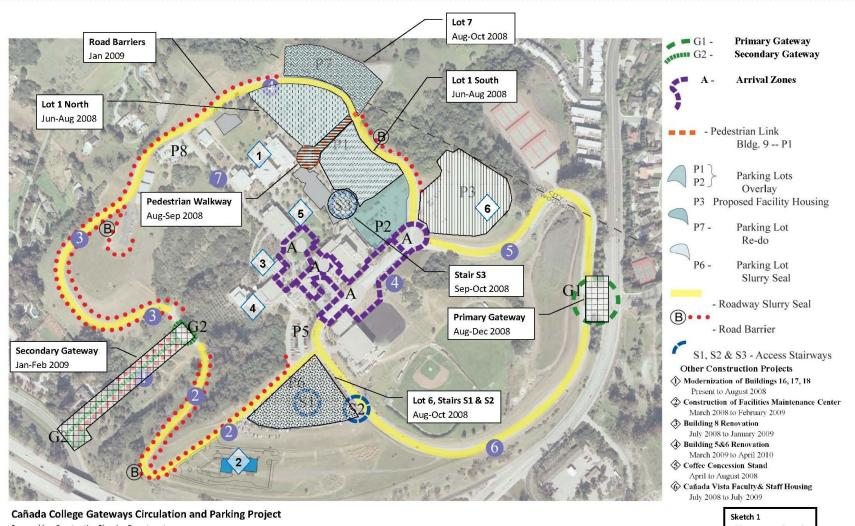




# Completing the Renaissance Graciousness, Accessibility & Safety

- New landmark entries
- Improved vehicular and pedestrian interfaces
- Improved accessible paths of travel
- New wayfinding signage
- Enhanced safety and security
  - upgraded lighting
  - security surveillance cameras
- Safe and welcoming pedestrian crossings
- Improved arrival zone
- New spaces to support campus activities

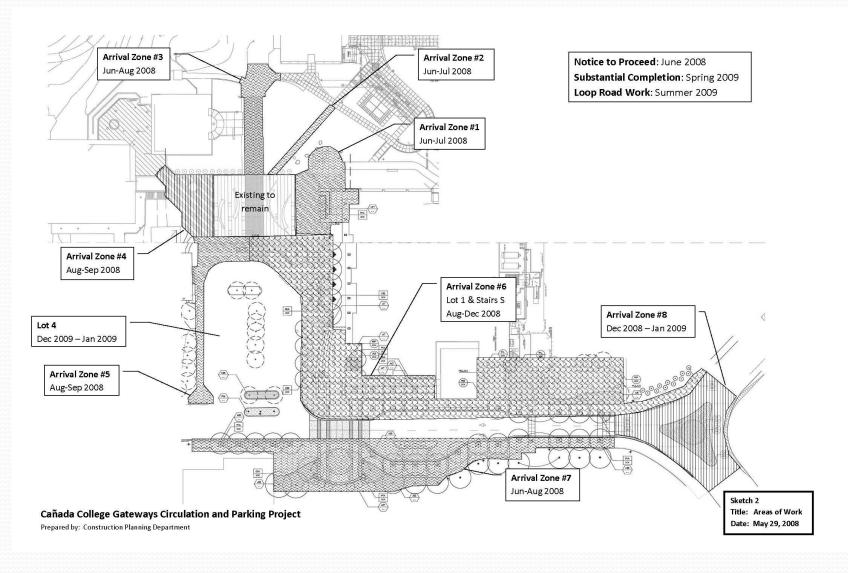
#### **Zones of Construction**



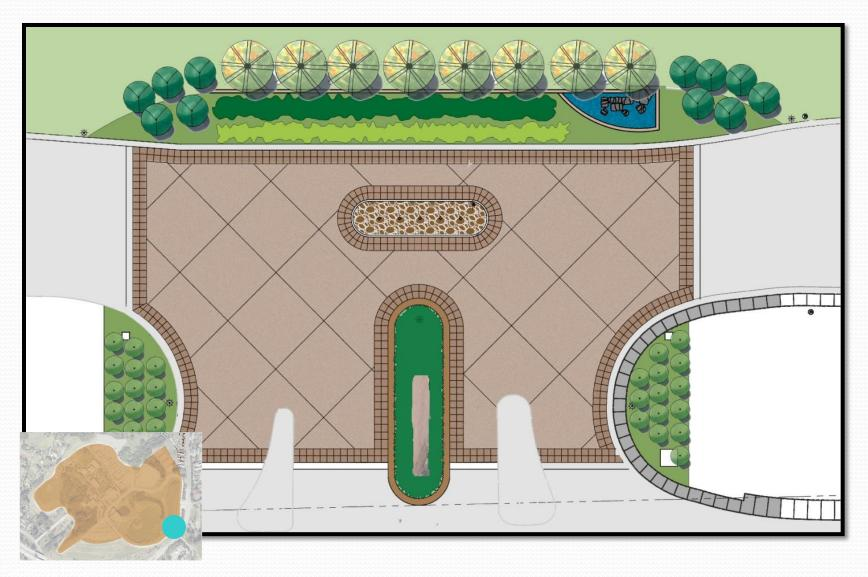
Prepared by: Construction Planning Department

Title: Areas of Work Date: May 29, 2008

#### **Zones of Construction**



#### **Proposed Primary Gateway @ Farm Hill Blvd**



## **Existing Primary Gateway @ Farm Hill Blvd**



#### **Proposed Primary Gateway @ Farm Hill Blvd**





# Proposed Island Median @ Farm Hill Blvd





#### **Proposed Monument @ Farm Hill Blvd**




# **Existing Secondary Gateway at Cañada Road**



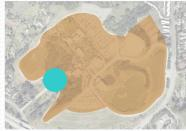


# Proposed Secondary Gateway at Cañada Road



# **Existing Secondary Gateway Cañada Road**





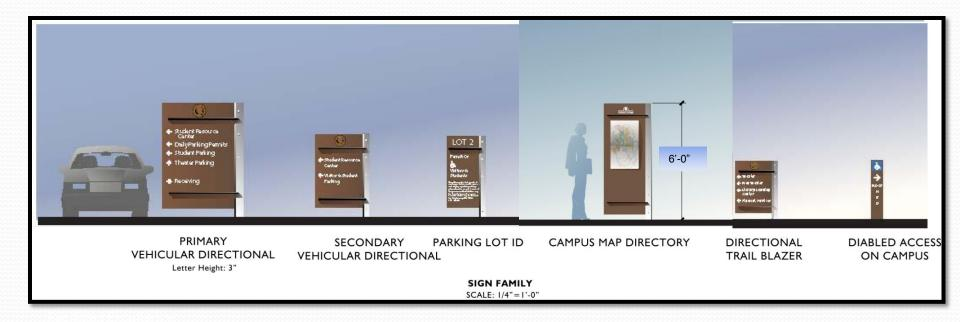
#### Proposed Secondary Gateway at Cañada Rd.



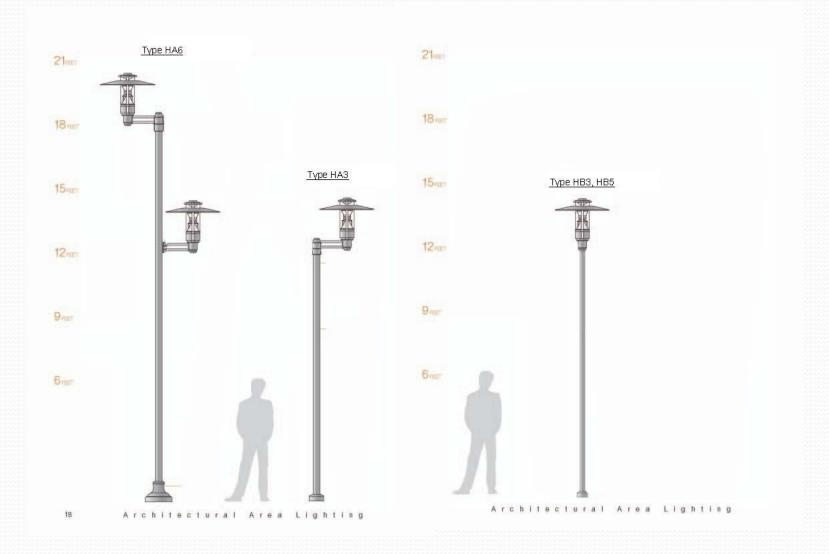


# **Wayfinding Signage**

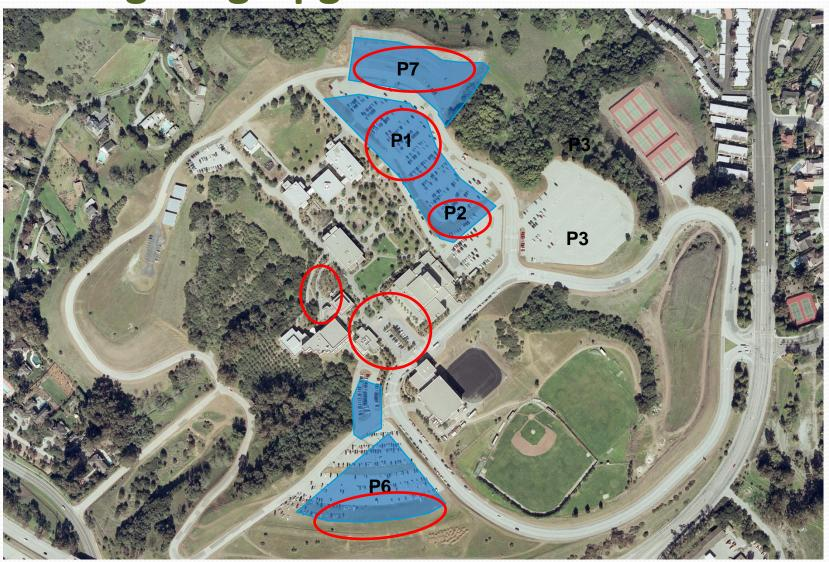
- Primary Vehicular Directional
- Secondary Vehicular Directional
- Parking Lot ID
- Campus Maps
- Pedestrian Directional
- Disabled Access Directional Bollard



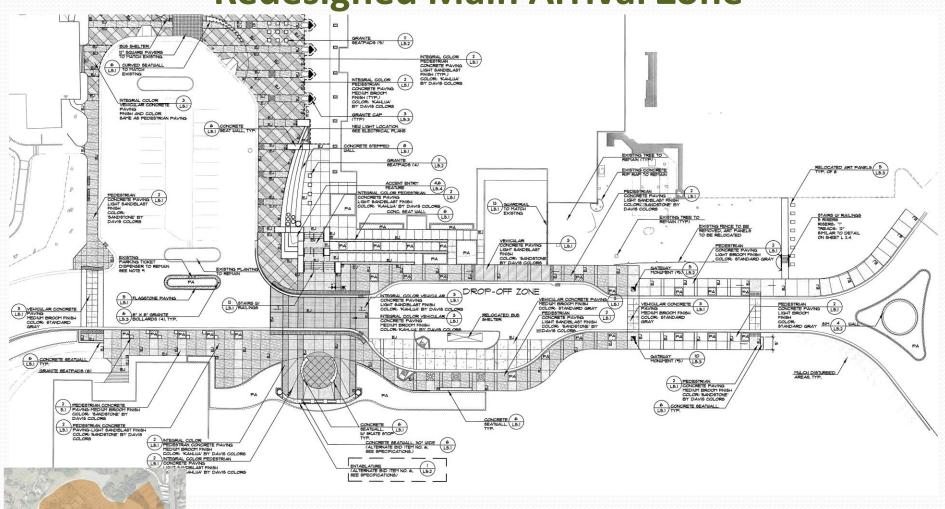
# **Lighting Improvements**



# **Lighting Upgrades**



#### **Redesigned Main Arrival Zone**



## **Redesigned Main Arrival Zone**



# Perspective View from new Bus Stop

